REVIEW ARTICLE

Ecosystem engineering in the Quaternary of the West Coast of South Africa

David R. Braun ^{1,2} [John Tyler Faith ^{3,4} Matthew J. Douglass ^{5,6}
Benjamin Davies ³ Mitchel J. Power ^{3,7} Vera Aldeias ⁸ Nicholas J. Conard ⁹
Russell Cutts ¹⁰ Larisa R. G. DeSantis ¹¹ Lydie M. Dupont ¹² Irene Esteban ¹³
Andrew W. Kandel ¹⁴ 💿 Naomi E. Levin ¹⁵ Julie Luyt ¹⁶ John Parkington ¹⁶
Robyn Pickering ^{17,18} Lynne Quick ¹⁹ Judith Sealy ¹⁶ Deano Stynder ¹⁶

¹The George Washington University, Center for the Advanced Study of Human Paleobiology, Washington, District of Columbia

Revised: 30 June 2020

- ⁵College of Agricultural Sciences and Natural Resources, University of Nebraska-Lincoln, Lincoln, Nebraska
- ⁶Agricultural Research Division, University of Nebraska-Lincoln, Lincoln, Nebraska
- ⁷Department of Geography, Natural History Museum of Utah, University of Utah, Salt Lake City, Utah
- ⁸Interdisciplinary Center for Archaeology and Evolution of Human Behaviour (ICArEHB), Universidade do Algarve, Faro, Portugal
- ⁹Department of Early Prehistory and Quaternary Ecology, University of Tübingen, Schloss Hohentübingen, Tübingen, Germany
- ¹⁰Emory University-Oxford College, History and Social Sciences (Anthropology), Oxford, Georgia
- ¹¹Department of Biological Sciences, Vanderbilt University, Nashville, Tennessee
- ¹²MARUM–Center for Marine Environmental Sciences, University of Bremen, Bremen, Germany
- ¹³Evolutionary Studies Institute, University of Witwatersrand, Johannesburg, South Africa
- ¹⁴The Role of Culture in Early Expansions of Humans, Heidelberg Academy of Sciences and Humanities, Tübingen, Germany
- ¹⁵Department of Earth and Environmental Sciences, University of Michigan, Ann Arbor, Michigan
- ¹⁶Department of Archaeology, University of Cape Town, Cape Town, South Africa
- ¹⁷Department of Geological Science, University of Cape Town, Cape Town, Western Cape, South Africa
- ¹⁸Human Evolution Research Institute, University of Cape Town, Cape Town, Western Cape, South Africa
- ¹⁹African Centre for Coastal Palaeoscience, Nelson Mandela University, Port Elizabeth, South Africa

Correspondence

David R. Braun, The George Washington University, Center for the Advanced Study of Human Paleobiology, 800 22nd Street, NW, Suite 6000, Washington, DC, 20052. Email:david_braun@gwu.edu

Funding information

University of Cape Town Archaeology Department and Human Evolution Research Institute; National Research Foundation (South Africa): 84407; National Science Foundation, Grant/Award Number: 1826666

Abstract

Despite advances in our understanding of the geographic and temporal scope of the Paleolithic record, we know remarkably little about the evolutionary and ecological consequences of changes in human behavior. Recent inquiries suggest that human evolution reflects a long history of interconnections between the behavior of humans and their surrounding ecosystems (e.g., niche construction). Developing expectations to identify such phenomena is remarkably difficult because it requires understanding the multi-generational impacts of changes in behavior. These long-term dynamics require insights into the emergent phenomena that alter selective pressures over longer time periods which are not possible to observe, and are also not intuitive based on observations derived from ethnographic time scales. Generative models show promise for

²Department of Human Evolution, Max Planck Institute for Evolutionary Anthropology, Leipzig, Germany

³Natural History Museum of Utah, University of Utah, Salt Lake City, Utah

⁴Department of Anthropology, University of Utah, Salt Lake City, Utah

probing these potentially unexpected consequences of human-environment interaction. Changes in the uses of landscapes may have long term implications for the environments that hominins occupied. We explore other potential proxies of behavior and examine how modeling may provide expectations for a variety of phenomena.

KEYWORDS

archaeology, evolution, generative modeling, niche construction, paleoecology, South Africa

1 | INTRODUCTION

Climate-driven ecosystem change has influenced human behavioral and biological evolution for the past 5 Ma,^{1,2} and there is now awareness that humans, in turn, have played a significant role in shaping Earth's ecosystems.³⁻⁵ The complex and dynamic relationship between humans and the ecosystems in which they have lived provides a record of the human response to tremendous and sometimes rapid environmental change. Understanding this history has direct implications for our comprehension of and response to future climate change.⁶ Identifying critical features of these relationships in the past has been challenging because (a) the consequences of humanecosystem coupling are often displayed over long time frames (1,000s-10,000s of years), (b) the resolution of local environmental proxies is often out of sync with highly-resolved regional-to-globalscale archives, and (c) we lack robust tools to disentangle the dynamics of natural and human systems, and their coupling, using archaeological and paleoecological datasets. We require new approaches to investigate human-environment interactions in deep time and gain a better understanding of signatures of anthropogenic impacts on past landscapes. Real strides in this work will require an integration of existing datasets to connect archaeological, paleoclimatic, paleontological, paleoecological, and geological archives that are extensively timeaveraged. Here we hope to contribute our knowledge about the evolutionary consequences of human impacts on ancient ecosystems by exploring ways that the archaeological record can be leveraged to investigate triple inheritance theory in the context of time frames that extend across hundreds of thousands of years.⁷

The study of ancient behavior is often considered to be a study of adaptive changes in the past. Although we do not know the adaptive significance of many variation observed in the archaeological record, the assumption has often been that such changes benefited the fitness of hominins.⁸ Investigations of the evolution of certain behaviors often look at variability in both the archaeological record and climate, under the assumption that the former must represent adaptations to the latter.⁹ When explicit investigations are performed, the timing of behavioral and environmental changes is rarely synchronous.^{10,11} This may be related to differences in our ability to detect and/or measure variability in the behavioral record at the same resolution as in the climatic record.¹² Currently, there are few recognizable differences in the more ancient records of hominin behavior (e.g., prior to the Late Pleistocene) which correspond with welldocumented climatic fluctuations. This is likely also attributable to the fact that environmental changes have their own variability within and between hominin habitats in the past.¹³ As such, there are a variety of environmental conditions to which hominins adapt, and the changes we see in the archaeological record may occur over millennia.¹⁴

The challenge is then to understand how the individual actions by hominins in the past result in the time-averaged archaeological record. Recently, many high-resolution attempts have investigated the exact parameters that can be modeled to explore the relationship between environmental variation (e.g., water availability, stone availability) and the human behavioral response to these effects (e.g., stone artifact frequency, type of artifacts found).¹⁵⁻¹⁷ In contexts with high temporal resolution, well-resolved behavioral changes may be linked to specific climatic events,¹⁸ yet the vast majority of our understanding of the past relies on traces of behavior and records of past climates that are substantially time-averaged.¹⁹ It is tempting to assume that the information preserved on time-averaged landscapes is not informative for understanding evolutionary patterns because of the inability to temporally link climate and behavior. However, as the identification of factors that shape and organize behavior depends on their persistence through time, time-averaged contexts may provide greater clarity on evolutionary patterns.²⁰ While it is more difficult to conceptualize processes that generate these contexts relative to shorter timescales, the integration of generative (agent based) modeling allows insights into ways that we can create expectations of the archaeological and paleoecological record over longer spans of time.^{21,22} In this manuscript we explore aspects of the coupling of human and natural systems in the Cape Floral Biome, specifically in the ecosystems of the western coastal plain of South Africa that share specific ecological parameters (winter rainfall, low nutrient soils, high endemism).²³

2 | THE FYNBOS ECOSYSTEM IN SOUTH AFRICA: AN ANTHROME?

In contrast to the large body of research exploring how the natural world has influenced human evolutionary history,^{1,2} there is less understanding of how humans influence the natural world over evolutionary time-scales (10³–10⁶ years.).²⁴ Empirical data from younger time periods indicate that humans are ecosystem engineers with wide-ranging impacts on past systems,^{3,4,25} yet there has been little investigation of these issues deeper in time (>10 Ka). A major challenge is the perceived difficulty of integrating measures of environmental change from the geologic record, which typically occurs over

thousands of years, with interpretations of human behavioral patterns that are understood at ethnographic timescales that are often shorter than a human lifespan (e.g., hunting activities, movement patterns). This has hindered a comprehensive understanding of humanenvironment interactions and the co-evolution of human and natural systems deeper in time (i.e., >10 Ka). We outline a framework for studying these relationships through examination of a system that is ideally suited to this purpose: the Quaternary archives of human and natural natural systems from the West Coast of South Africa.

The West Coast represents the core of the hyper-diverse Cape Floristic Region,²⁶ an area encompassing approximately 90,760 km² along the southern and southwestern margin of Africa. The Cape Floristic Region is characterized by exceptional floral diversity, including ~9.000 plant species, of which over 68% are endemic.²⁷ Fynbos is the dominant vegetation type and includes three main types: fynbos (fynbos heathland), renosterveld, and strandveld. Fynbos vegetation is dominant and characterized by sclerophyllous fire-dependent shrubland occurring on low-nutrient soils: renosterveld occurs on more nutrient-rich soils and consists of evergreen asteraceous shrubs with a rich herbaceous understory; and strandveld is a littoral thicket vegetation dominated by sclerophyllous broad-leaved shrubs and Restionaceae (restios), with succulents increasingly dominating on the western coastal plain of South Africa. The climate of the western coastal plain of South Africa is Mediterranean, characterized by hot, dry summers and cool, wet winters (i.e., winter rainfall zone). Fire plays a key role in structuring vegetation communities.²⁸ In contrast to the diverse floras, the western coastal plain has historically supported a community of large mammalian herbivores dominated by small-bodied browsers which are relatively low in species diversity and biomass.²⁹

Human impacts on ecosystems of the West Coast of South Africa in historic times are well-documented, and include landscape transformation and fragmentation, introduction of invasive species, altered fire regimes, and eradication of large mammals.²⁹⁻³¹ At the same time. the archaeological record attests to a human presence on the western coastal plain that extends for at least the last million years.³² Archaeological and paleoenvironmental archives provide clues suggesting considerable prehistoric human impacts on the hyper-diverse fynbos biome well before European colonization of South Africa (17th century). Pastoralists brought livestock to the region \sim 2,000 years ago, and historic accounts indicate that they used fire to promote grass growth for their herds, some of which were massive in size.^{29,32,33} The combination of fire and overgrazing and its effects on historic vegetation change is suggested by pollen records of the West Coast of South Africa.³⁴ This signature provides a clear basis for inferring similar effects in longer-term sedimentary archives. Further back in time, archaeological evidence attests to increasing human impacts (e.g., greater harvesting pressure) on marine and terrestrial faunas through the Holocene, likely due to increasing human population.^{35,36}

This demographic shift has also been invoked to explain (in part) the extinction of several large-bodied grazers in the Cape Floristic Region near the Pleistocene-Holocene transition.³⁷ Changes in the diversity of mammalian species in the Cape Floristic Region are evident in the Late Pleistocene. Faunal diversity (richness) is highest in the

earliest parts of the fossil record on the West Coast of South Africa.^{32,38} Temporal declines in species richness is evident, with the lowest diversity recorded in the late Pleistocene and Holocene record. Many of these changes may be related to the different temporal contexts of these records (i.e., greater time averaging earlier in the Pleistocene record). However, there are precipitous drops in species richness in the fossil record at the end of the Middle Pleistocene (Hoedjiespunt, Duinefontein)^{39,40}compared to earlier time horizons.

Other aspects of the paleoecology of the Cape Floristic Region on the West Coast of South Africa are less well known. In particular, the prehistory of how humans used fire in the landscape of the Cape Floristic Region remains poorly understood. Hominins had acquired sophisticated knowledge of fire by at least 164,000 years ago.⁴¹ Investigations on the origin of pyrotechnology identified evidence for the possible use of fire by the Early Pleistocene elsewhere in southern Africa.⁴² Anthropogenic fire regimes may have aided foraging activities in the low nutrient parts of the ancient landscape.⁴³ Similar patterns have been identified in Australia where burning of the landscape increases landscape heterogeneity and amplifies biodiversity.⁴³

There is intriguing evidence suggesting that the human footprint in the hyper-diverse fynbos biome is both ancient and considerable. However, the long-term human impact on this landscape, and its compound influence on trajectories of human-ecosystem coupling, have yet to be fully explored. In depth investigation of the impact of humans on ancient landscapes in South Africa needs to answer several key questions: To what extent is the current composition of the fynbos biome on the West Coast of South Africa an anthropogenic biome?²⁴ Has the long history of humans in this environment resulted in an ecosystem that requires some degree of human impact to maintain a stable state? Is the present ecosystem the product of passing certain thresholds in the interaction between environmental and human influences?

The answers to these questions will have profound impacts on our understanding of ecological inheritance, in the sense that even Pleistocene hominins may have inherited an ecosystem that was perturbed by previous generations of hominins.44 An exploration of human impacts on these ecosystems will provide the rare instance where archaeological data can provide input on the interplay between humans and their environments on a spatio-temporal scale that is relevant to evolutionary mechanisms.⁴⁵ To explore these patterns at these scales, it is necessary to investigate the archaeological record in novel ways. Hypotheses need to be framed in a way that takes account of the vastly different scales that different pieces of information provide. Integration of broad-scale climatic records (e.g., offshore sediment cores) need to contend with the fact that these records represent highly-resolved time frames, yet spatially amalgamated information. On the opposite end of this spectrum are local environmental records that provide information with relatively small spatial averaging. The integration of these datasets will provide the chance to understand how local environmental contexts differ from, or responded to, broader climatic influences. The differences between these two records may provide insights into how humans modified local ecosystems.

The habitats of the West Coast of South Africa represent an ideal location to investigate the possible influence of human behaviors on ancient ecosystems because of several key factors. First, long-term records of environmental change are available in both terrestrial and marine contexts. These long-term records allow us to model the relationship between global climate changes and local ecosystem structure. This provides the chance to explore how ecosystem change is reflected in archaeological and geological records in which long timespans are recorded as a cumulative record of individual interactions (i.e., time-averaging). Second, the presence of multiple eoliandominated sedimentary exposures allows for landscape-scale investigations of human and natural systems spanning the past one million years of human occupation in the Cape Floral Biome (Figure 1). Third, multiple generations of archaeologists and geologists working on Quaternary research in the region have generated numerous large and well-curated archaeological, geological, and paleoecological collections.^{23,39,47-49}

3 | EVOLUTIONARY PATTERNS IN ARCHAEOLOGICAL DATA

Investigations into the evolutionary significance of hominin behavior have often focused on large-scale trends in hominin behavior.⁵⁰ As previously noted, broad-scale behavioral changes are often assumed to represent advances in some fitness benefit.⁵¹ There is evidence that tool use does reflect changes in access to certain resources (e.g., cutmarks that reflect changes in access to mammalian food sources), however current evidence is paltry and often contested.⁵² Investigations into long-term trends in form of artifacts⁵³ or

landscape-scale behaviors⁵⁴ assume that some kind of fitness benefit is accrued in association with these changes in behavior. The empirical archaeological record provides a basis for measuring changes in behaviors, but these are most likely context dependent.⁵⁵ Recent reviews of long-term trends in the archaeological record show that even when certain linear trends exist (e.g., changes in artifact dimensions over time), more complex interactions exist between contextual variables and the behavioral record. In other words, no single behavioral variable can capture the full spectrum of the intersection between hominin behavior and ecology.⁵⁵ Many of the models of the evolutionary significance of human behavior are rooted in human behavioral ecology.⁵¹ These approaches often explore differences between modeled behaviors and those identified in the archaeological record.³ The power of these models is that they require archaeologists to be explicit about the assumptions of behavior inherent in evolutionary explanations and generate theoretically-informed predictions of behavioral change. Behavioral ecological approaches are ideal for explaining archaeological patterns because they focus on direct relationships between empirical data and hominin responses to environmental patterns. Theoretically, both can be modeled and investigated.

Behavioral ecological approaches are useful for explaining the day-to-day activities of individuals in the past, providing insights into interactions between individuals and their local selective environment.⁸ Large-scale processes may be more relevant to evolutionary selection, yet they might not be sufficient to explain variability in individual behaviors.³ Selection is evident as emergent patterns that occur not only through the realization of short-term goals but also through interactions that are not obvious from individual-level behaviors.⁴⁵ The difficulty with these broader processes is that they operate at spatial and temporal scales that do not easily translate to our

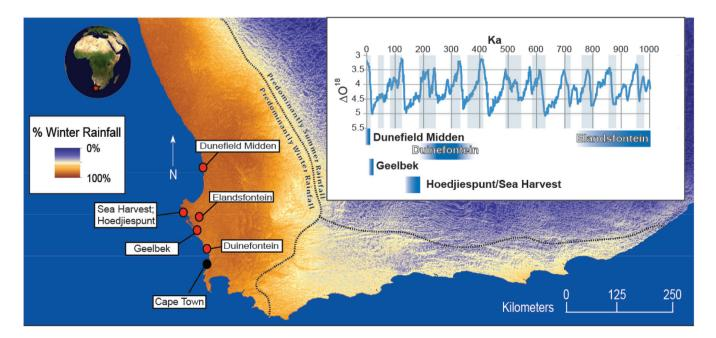


FIGURE 1 Location of examples of West Coast archaeological landscapes that can be investigated. Inset: The approximate chronology of archaeological localities relative to the δ^{18} O record from Barnola et al⁴⁶

ethnographic understanding of behaviors.⁵⁶ Although there are some examples of humans implementing changes in behavioral patterns that are directly focused on ecosystem engineering,⁵⁷ it is also likely that many of the long term modifications to ecosystems are unconscious.⁵⁸ The overall evolutionary consequences of individual behaviors are best observed over time scales that may have been impossible to predict at the time of behavioral change. Emergent patterns in the archaeological record require us to investigate contextual variables at spatial and temporal scales more relevant to human evolutionary processes (e.g., thousands of years and square kilometers).

These types of emergent patterns of behavior and their ecological correlates operate at scales that are more relevant to the growing body of theory on niche construction.⁷ Although niche construction is difficult to identify in modern contexts,⁵⁸ it has gained significant traction in archaeological literature.³ This is particularly interesting because of the possibility that niche construction, for example, can contribute to our understanding of triple inheritance.58 In other words, do ancient hominins inherit an ecosystem that is modified in such a way that subsequent generations are adapted to this modified environment? This provides a conundrum for archaeologists and paleontologists because we often look at hominin behavior as a response to environmental change. If, in fact, ancient hominins were responsible for constructing local habitats, then identifying their responses to global climatic changes may not be the best line of inquiry.⁷ The real question is whether or not we can correctly identify components of human impacts on local ecosystems. Attempts to identify Pleistocene hominin impacts have suggested that our predecessors have little influence on ancient ecosystems.^{49,59} However, humans currently influence almost every ecosystem on the planet,⁶⁰ so it seems unlikely that human activity had no influence in the remote past.

A further difficulty in identifying niche construction relates to timing. Although niche construction can be manifested in numerous ways, two major features of niche construction are usually changes in behavioral patterning and consequent changes in the environment.⁷ Examples of niche construction often relate to local perturbations of environments (although it can also involve relocation). Inceptive niche construction is the result of events in which human behavior changes, and the ecosystem structure responds to those behaviors. Counteractive niche construction relates to attempts by hominins to modify local ecosystems such that they can ameliorate the impact of broaderscale environmental changes. Each of these examples requires an understanding of the timing of events. In highly-resolved archaeological and paleontological sequences, the timing of these events may be relatively easy to assess.²⁵ However, a majority of the archaeological record represents palimpsests of behaviors that occurred over long periods of time,²⁰ making the identification of the timing of perturbations difficult to assess. The timing of these events is important, as it may be difficult to assess the difference between groups of hominins moving into a location because of a more favorable environment, as opposed to humans moving into a habitat, and by their actions, creating a more favorable habitat. It may only be through the power of generative modeling that we are able to identify these features.⁶¹ Generative models employ agents in simulated ecosystems to create hypothetical archaeological records. This simulates the process of time-averaging by allowing agents to create records that overlap depending upon changing environmental conditions.

4 | MODELING THE PAST

Investigations of long-term trends and ecological inheritance require an understanding of time-averaged records of behaviors. The challenges of teasing apart human-driven versus natural ecosystem changes, and the interactions between them, can be addressed through generative modeling.⁶¹ Generative models, in which micro-scale interactions produce macro-scale patterning, are particularly powerful in their ability to develop testable predictions concerning expected empirical patterns in archaeological and geological archives under different configurations.²² The development of models requires well-founded assumptions of uniformity between observations of systems operating in the present and analogous processes operating in the past as reflected in archaeological and geological archives. These observations may be derived from contemporary human activity and ecological processes. However, while the formation of such archives is the outcome of short-term actions, patterning in these records relevant to human evolution and paleoecological processes occurs at temporal scales that exceed human lifespans. Such records not only accumulate evidence of individual human behaviors or ecological processes, but are also organized in time and space, resulting in emergent qualities that are not captured by a study of proximal causal mechanics alone.⁶² Paradoxically, the long duration of geological and archaeological data which allows us to view timetransgressive patterns is exactly the feature that makes understanding their dynamics so difficult.

Computer simulations can circumvent this difficulty by representing the "verbal logic"63 of a process or system presumed to have operated in the past, functioning as a laboratory where that logic can be tested and outcomes compared. Generative models such as agent-based and individual based models are well-suited to the task of understanding long-term accumulations by simulating how patterning emerges through the interactions of individual system components over time.⁶¹ Parameter spaces, or combinations of variables defining the totality of possible outcomes,⁶⁴ are explored incrementally to evaluate their influence on the behavior of the model.²¹ When grounded in an experimental framework, generative models can be used to evaluate the ways in which a set of proposed mechanisms might be expected to produce patterning in an observed archaeological or paleoecological proxy, and suggest empirical tests for evaluating their differences. The objective is to understand how the patterns form in a proximal sense; that is, in the absence of wider organizing forces, how the mechanics might be expected to behave. In particular, we focus these models on proxies that are abundant in the archaeological and paleoecological record, which increases the likelihood of having large enough datasets to compare these patterns across more than one parameter configuration.

An example application explores the record of ungulate dental remains as ecological proxies of ancient ecosystems. Stable carbon isotopes (δ^{13} C) are widely used to track the relative contribution of C₃ (dicots and temperate grasses) and C₄ (tropical grasses and sedges) plants in the diets of fossil herbivores.^{65,66} Unlike other African settings, the West Coast is dominated by C₃ grasses, reflecting the dominance of winter rainfall and a cool growing season,⁶⁷ though there is evidence for some C₄ grasses during the Pleistocene.⁴⁰ This poses a challenge for interpreting the δ^{13} C signature of fossil teeth, because it is uncertain whether a C₃ signature reflects consumption of C₃ grasses or dicots. This issue can be rectified through application of dental microwear texture analysis (DMTA), which discriminates between consumption of grasses and dicots based on patterns of microscopic wear (e.g., scratches and pits) on tooth enamel.⁶⁸ Both proxies in tandem can inform on whether fossil herbivores were consuming dicots versus grasses, and whether those grasses were C₃ or C₄.

To capture important elements of this process, we model habitats with different levels of fragmentation (reduction of continuous tracts of a single vegetation type), different amounts of woody and graminoid vegetation, and different proportions of ungulates adapted to grazing versus browsing (as well as mixed feeding). The underlying maps that detail the distribution of vegetation are necessarily amalgamations based on potential frequencies of vegetation as determined from our knowledge of the ecosystem of the Pleistocene.⁶⁹ Although models, like this one, are heavily influenced by the underlying maps of ecosystems, we choose to keep the basic parameters of these modeled ecosystems vague so that they have broader applicability across a range of possible locales. By modifying the parameters of the underlying vegetation maps, we can then assess the influence of various components of the vegetation structure. This provides the chance to explore the proxies of ancient vegetation in more detailed ways (e.g., spatial distribution, seasonal variation).

We develop these models to predict the variation in proxies of ancient vegetation using multiple simulated proxies of ungulates. These simulated ungulates move and feed, thereby recording simulated proxies of the habitat they occupy both in and on their teeth (i.e., isotopic signature and dental wear). These simulated proxies are then "discarded" into an accumulated and time-averaged record. After a simulated animal dies, these teeth are deposited in a virtual sedimentary record. Once this virtual sedimentary record of dental specimens has been created, it can then be sampled across space. This sampling simulates the vagaries of the fossil record, whereby not all ancient habitats can be sampled at equivalent levels. It is then possible to use combined isotopic and microwear signatures to explore the extent to which paleodietary signatures faithfully represent different vegetation regimes (Figure 2).

This example (M1) exhibits the key traits of the experimental approach of generative modeling we use to address time-averaged records. The parameter space is defined by variables that can be explored within clearly delineated limits (e.g., highly fragmented to highly homogenous habitats). The individual activities of ungulates, played out over time, produces aggregate patterning in the attributes of the simulated dental assemblage. Additional models, used to explore different processes and proxies, follow similar form. For

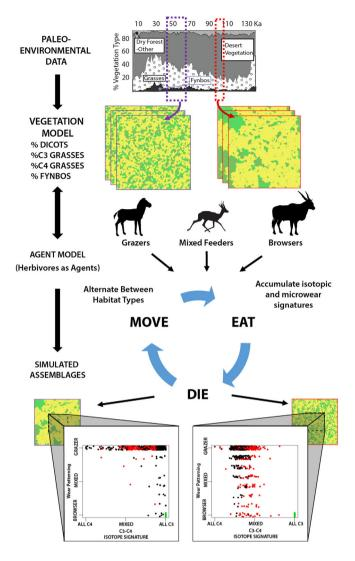


FIGURE 2 The spatial distributions of different vegetation types (e.g., C3/C4 monocots, C3 dicots) on simulated landscapes are informed by paleoenvironmental proxies (in this example pollen from GeoB1711-4).⁷⁰ Agents move through those spaces, consuming vegetation according to given dietary rules. They accumulate isotopic signatures (1st 30% of time steps) and dental microwear (short term: last 10% of time steps). Their teeth become the local fossil assemblage. These assemblages are then sampled. Resulting patterns are used to develop hypotheses about the empirical data from the paleontological record. The two landscapes (reflective of different vegetation patterns) can be distinguished by variation in microwear (y-axis) and hypothesized carbon isotope signatures (ac-axis) in mixed feeders (black dots), grazers (red dots), and browsers (green dots)

example, another model (M2) explores how the distribution of fuel load (vegetation that can be burned), the return rates of different plants, and ignition frequency⁷¹ contributes to evidence of different burning regimes on ancient landscapes (e.g., polycyclic aromatic hydrocarbons, burned phytoliths, microcharcoals).^{72,73} A third (M3) examines how lithic reduction and selection, as well as patterns of forager movement (e.g., tortuosity) and raw material availability, contribute to geometric attributes in stone artifact assemblages.^{22,74} These generative models, discussed in more detail below, can be used

to derive expectations from different configurations of human behavior (e.g., firing, movement) and environmental conditions (e.g., fuel loads, raw material distributions) on time-averaged records (e.g., microcharcoals, artifact assemblages).

The findings from this experimental stage are then used to suggest mechanisms that might lead to the emergence of known patterns, providing provisional explanations and opportunities to seek links between multiple models. For example, a parameter configuration in M3 might be shown to produce patterning in stone artifact assemblages consistent with those recorded in the field, while a configuration in M1 might be consistent with recorded distributions of isotope and wear patterning. Through the theoretical link of humans seeking desirable habitats for hunting and foraging, for example, we aim to determine whether both patterns (stone artifacts and dental patterning) might emerge from a common socioeconomic process (foraging) as expressed in the model. If they do, then the theoretical link is provisionally secure. If not, then the theoretical link requires reconsideration, leading to insights into the processes in question based on the mechanics of the models themselves.

These coupled models are placed into a spatially-explicit context where resource availability is driven using the long-term paleoclimate proxy data (e.g., marine cores), with knock-on effects for human populations. At the same time, human agents within the models are given the capacity to change their behaviors, such as rates of burning or species targeting, in response to changes in the environment. In the outcomes of these interactions, constrained by the empirical patterning discussed above, we examine how human groups, given certain capacities for adaptation, may influence the local environmental conditions analogous to those found through time. The variation in (modeled) forager response to different levels of habitat variation and comparisons with the empirical archaeological data help us develop hypothetical narratives about how the human response to environmental change varied through time, identified using regularities in model time-series outcomes.²¹ We then compare this with measures of human impact on environments to determine which aspects (if any) of ecosystems on the West Coast of South Africa may be the product of-and potentially dependent on-human behavior.

5 | PRELIMINARY RESULTS: LANDSCAPE USE

Models of the ecosystems of the West Coast of South Africa are still ongoing and require further data to provide a fuller explanation of the interaction between hominin behavior and ecosystem variance. However, some understanding of changes in hominin movement patterns allows for a preliminary investigation into how humans may have used landscapes differently in the past.⁷⁵ Here we focus on the archaeological records of two well-studied ancient landscapes at different temporal scales. The Geelbek Dunes have been the subject of intensive landscape scale archaeological investigation for over a decade.⁷⁶⁻⁷⁸ Deflation of Quaternary deposits in the Geelbek dunefield has exposed several land surfaces (e.g., paleosols) that have been dated and provide insights into the use of these ancient ecosystems from the Middle Stone Age (~150 ka) through to recent times (~200 years BP).^{77,78} Although most archaeological materials were recovered from surface contexts, the ability to identify underlying paleosols that are associated with specific time horizons allows for an understanding of changes in landscape use at different times in the past.^{77,78} The extensive mapping that has been conducted throughout this dunefield provides a rare opportunity to investigate these patterns over relatively large spatial scales.⁷⁸ High densities of stone artifacts recovered from these landscapes allow for an investigation of the types of movement proxies that are described in our models.

The ecosystems of the mid-Pleistocene of the Cape Floristic Region are recorded in another nearby dunefield locality known as Elandsfontein. Over 100 years of investigation into the prehistory of Elandsfontein have produced one of the largest faunal assemblages available from the African mid-Pleistocene.39,79,80 Excavations at Elandsfontein have recorded the presence of hominins that produced Acheulean tools^{32,79,81} and indicate that hominins had some behavioral association with the fauna found at the locality.⁸² Explorations of the isotopic ecology of the region suggest that hominins occupied this environment at a time when the region hosted an abundant large mammalian fauna in association with an ecosystem that differs dramatically from the contemporary low-nutrient strandveld that exists in the region today.^{32,83-85} Hominins may have transported stone artifacts to the dunefield to gain access to large mammal resources. These ancient landscapes likely date from the mid-Pleistocene and may even predate the Brunhes-Matuyama boundary.³²

The Quaternary archaeological record indicates a temporal increase in the movement pattern of stone-tools through space.⁸⁶ This is likely associated with changes in movement patterns that relate to shifts in the biology and sociality of more recent hominin populations.⁸⁷ We expect broad differences in the use of space to reflect the evolution of behavior and sociality through time. The needs and capabilities of mid-Pleistocene hominins, which predate the dramatic behavioral changes seen with the appearance of modern humans,⁸⁸ will likely be reflected in more tortuous movement with fewer instances of longer-distance linear transport. These patterns are expressed in the archaeological record as the result of cumulative behaviors which translate to emergent patterns when repeated over millennia.⁷⁴ Ethnographically, patterns of landscape use are largely dictated by the availability and distribution of resources. An increase in aridity during interglacial periods⁸⁹ may favor human mobility patterns that integrate large, more structured movement through space (i.e., greater connectivity between a network of targeted locations over large territories) and a greater reliance on logistical forays.⁹⁰ This is further enhanced by longer-distance social networks allowing a greater use of space in later time horizons.⁹¹

More tortuous paths are easily identified with behavioral indicators recorded in whole assemblages⁸⁷ (Figure 3). In archaeological contexts where assemblages are dispersed across large areas, it is possible to assess the overall landscape usage. Both Geelbek and Elandsfontein have multiple archaeological sites spread across laterally exposed landscapes for several kilometers.^{32,78} Analysis of stone artifact assemblages indicates that mid-Pleistocene (1.0–0.7 Ma) archaeological sites at Elandsfontein produce a pattern indicative of more circuitous paths and lower velocity of movement through the landscape (Figure 4). This stands in contrast to patterns exhibited in

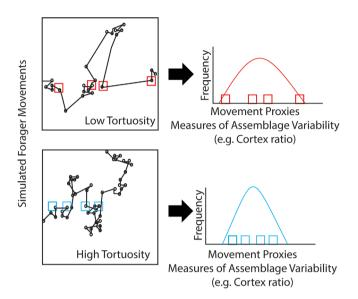


FIGURE 3 Stone-tool assemblage proxies (e.g., cortex ratio) have been developed to identify different patterns of landscape use in palimpsest contexts. The Y-axis represents the frequency of values of a given cortex ratio for a specific locale. The distribution of values represents multiple instances of these behaviors. In these two modeled scenarios, the distribution of values distinguishes between different levels of movement tortuosity on landscape scales

the "bays" (deflation surfaces where Quaternary sediments are exposed at the surface) of the Geelbek dunefield. Based on geological context and results of radiometric studies, specific archaeological collections from the individual "bays" can be definitively assigned to specific time frames. Thus, it is clear that the behavioral record from all localities at Geelbek reflect patterns of landscape use by huntergatherers who inhabited this region during parts of the Late Pleistocene and late Holocene (150-0.2 Ka). This patterning suggests that these hunter-gatherers utilized specific locations on the landscape as hubs of activity. These loci represent areas where occupation occurred repeatedly, while other locations on the landscape seem to show only sporadic use. It should be noted that a variety of different strategies of landscape use certainly existed in the past. However, its underlying structure may have shifted from the Early Pleistocene into the Late Pleistocene, such that hunter-gatherers used facets of the landscape in fundamentally different ways.⁹² This type of patterning would be expected when people use certain parts of the landscape for logistical forays and others as central places⁹³ and stands in contrast to the patterns exhibited at Elandsfontein, where hominins appear to use many parts of the landscape in similar ways (Figure 4).

It should be noted that the toolkits found at these two sites differ in terms of their technological patterns. In general, Elandsfontein contains large bifacially flaked cores in many localities, although there is significant variation across the dunefield. The archaeological record at Geelbek includes prepared core technology of the Middle Stone Age and small laminar technologies of the Later Stone Age. Furthermore, the collection strategies and temporal depth of these two sites differ greatly. The materials from Elandsfontein stem from systematic excavations of discrete stratigraphic units and derive from a horizon that is

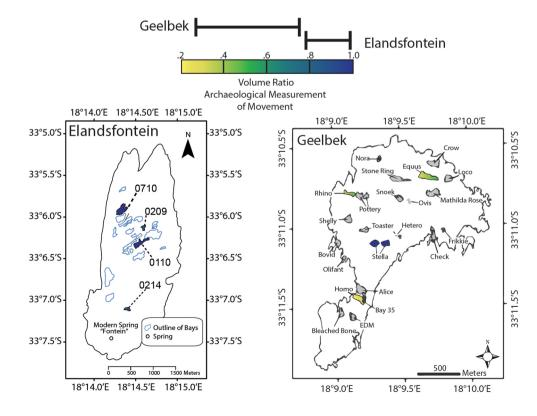


FIGURE 4 Preliminary archaeological data from Elandsfontein (1.0–0.7 Ma) and Geelbek ca. 150–0.2 ka dunefields. Archaeological indicators of movement (volume ratio) indicate higher degrees of tortuosity at Elandsfontein than that at Geelbek WILEY_Evolutionary Anthropology_

relatively contemporaneous across this ancient dunefield (although thousands of years of time averaging are still likely).³² The collections of artifacts from Geelbek stem from surface contexts associated with specific geomorphological features. Although the Geelbek collections come from deflated surfaces, the amount of time averaging there is likely less than that seen in the excavated samples from Elandsfontein.⁷⁷ Despite the differences in the types of stone artifacts and the formation processes of these assemblages, these indicators of assemblage-level movement allow useful comparisons because the time averaged nature of these assemblages is still reflective of past behavior.^{22,87} The analysis of behavior we describe here utilizes assemblage-level metrics which have been shown to display real patterns despite time averaging.⁸⁹ The volume ratio provides an opportunity to study landscape use patterns over very different spatial and temporal scales. These underlying patterns of mobility and landscape use represent fundamentally different ways of using ancient landscapes. They may similarly influence the perturbations that humans had on different landscapes through time. The presence of huntergatherers in certain regions has been shown to increase the frequency and distribution of ignitions.⁷¹ As such, variability in mobility patterns may structure the patterns of fire regime changes on landscapes in the past.

6 | INITIAL MODELS: LANDSCAPE SCALE COMBUSTION PATTERNS

The differences in mobility patterns documented at Elandsfontein and Geelbek may translate to variable anthropogenic perturbations of these ancient ecosystems. Highly concentrated behavior in instances of high space redundancy may result in conspicuous concentrations of combustion. Fires may happen in concentrated areas (as opposed to being distributed widely across ancient landscapes),⁷³ impacting the available fuel load in certain parts of the landscape (i.e., lower fuel loads in places that have more recently burned).⁹⁴ We developed a generative model that uses forager movement patterns to dictate the frequency and spatial distribution ignitions. These models suggest that differences in landscape-scale patterns of hominin movement can result in altered vegetation communities. Biochemical proxies of wildfires in the past may provide a mechanism for understanding the distribution of larger landscape fires.

Local fire histories that deviate from patterns expected by local climatic variables and regional patterns of fire recorded in long-term records (e.g., microcharcoal records in offshore cores) are likely driven by local fuel conditions and potentially anthropogenic ignition. Identifying unprecedented increases in charcoal accumulation and the abundance of possible burned phytoliths as well as abrupt shifts in fire frequency may help identify anthropogenic fire regimes.⁹⁵ In addition, further indicators of anthropogenic fire will take advantage of advances in archaeological science and micromorphological investigations to identify anthropogenic combustion in general terms rather than individual instances (i.e., hearths).

Altered fire regimes can dramatically modify the vegetation structure of Cape Floristic Region plant communities.⁹⁶ We therefore expect that anthropogenic fire regimes will influence vegetation, leading to a disconnect between vegetation structure and climate. The frequency of ignitions may be influenced by anthropogenic impact, with the resultant size and duration of fires influenced by fuel load.⁹⁷ We use generative models to identify the influence of fire on ancient landscapes given different climatic factors. Generative models incorporate details of plant regeneration depending upon vegetation type. Our initial models indicate that dispersed ignitions (in high movement tortuosity scenarios) under high fuel load scenarios (e.g., glacial periods with increased rainfall) may cause fluctuation in species composition and extinction, which creates opportunity for diversification and speciation in different vegetation schemes⁹⁸; see Figure 5). This suggests that in the context of different patterns of forager movement, humans created different vegetation structures merely by modifying the way they used ancient landscapes.

These models can create expectations about the heterogeneity of landscape vegetation in the past. Generative models can establish scenarios whereby these patterns can be repeated over thousands of years to produce expectations for a time averaged paleoecological record under different fire regimes. This is one mechanism whereby anthropogenic impacts may, in fact, increase the diversity of certain ecosystems. It is possible that the specific movement patterns of foragers and associated climatic variables related to past habitats (e.g., higher rainfall under glacial conditions) may have been the key to higher ecosystem diversity in the past. The generative models that we have developed create expectations that we can investigate in the archaeological and geological record. At present

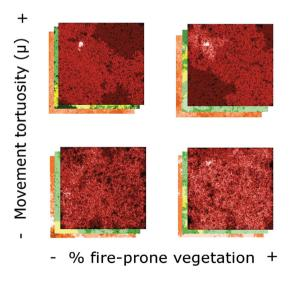


FIGURE 5 Preliminary conceptual model results showing outcomes of vegetation burning simulation within a two-dimensional parameter space defined by movement tortuosity and percentage of fire-prone vegetation cover. Outcomes, such as phytolith concentrations (red), vegetation age structure (green/yellow), and microcharcoal abundance (orange) are recorded as spatial grids

these models are based on assumptions about the Cape Floristic Region ecosystems rather than empirical data. Our model of ancient landscape behavior and its impact on fire regimes still needs far more refinement. However, we believe this may provide insight into some components of niche construction on a broader scale. In Australian contexts anthropogenic perturbation actually increases the return rate of some ecosystems.⁴³ These scenarios will test whether different movement patterns on ancient landscapes had an impact on the ecosystems of the West Coast of South Africa while demonstrating the intersection of long-term behaviors and ecosystem change.

7 | CONCLUSION

Understanding the evolutionary significance of aspects of hominin behavior in deep time is difficult.⁴⁵ Archaeologists have long relied on the tenets of human behavioral ecology to examine the evolutionary pressures on past human behaviors. Almost certainly foragers adapted to changing habitats throughout the Pleistocene to tailor their behavior to the variability in environmental contexts. These adaptive behaviors were implemented to increase the fitness of individuals and their immediate offspring in ways that align with concepts of inclusive fitness.⁸ These types of behavioral ecological approaches provide a powerful mechanism for generating expectations of past behaviors on an individual level,¹⁵ the long-term consequences of which may result in patterns that are not initially evident from individual actions. Emergent patterns that require thousands of years to develop are rarely conspicuous results of the behaviors that can be described on ethnographic time scales.⁵⁶ The time-averaged nature of the archaeological record (especially in the Middle and Early Pleistocene) requires archaeologists and paleoecologists to investigate patterning at this scale. Aspects of niche construction theory and the concepts of ecosystem engineering also require examinations at temporal and geographic scales that are beyond the bounds of many standard archaeological studies (e.g., single sites and relatively constrained chronostratigraphy). We have outlined an approach to the study of ancient human and environmental dynamics in the unique ecosystem of the Cape Floristic Region. It is plausible that the ecology of Pleistocene habitats in the winter rainfall region of southwest South Africa was entangled with components of human behavior. Generative modeling provides the means to create expectations for the archaeological record that may provide insights into possible niche construction in the past. In particular, we focus on patterns of movement that can be identified through basic measures in the archaeological record. These relatively simple differences may have long-term consequences in terms of the ways in which hominins perturbed habitats in the past. Human movement patterns may represent a distinct component of inceptive niche construction⁶ that is easily identifiable in long-term records of behavior. Exploring these evolutionary mechanisms in the past requires novel ways of looking at the archaeological record.

ACKNOWLEDGMENTS

The authors would like to thank John Murray and Robert Benitez for organizing an excellent session at the SAA meetings in Albuquerque, NM. Many of these ideas were developed in the course of exploring components of new research ideas in southern Africa and we thank David Patterson, Amelia Villasenor, Andrew Barr, Kay Behrensmeyer and members of the National Museums of Natural History Ecology Reading Group for numerous discussions that helped improve these ideas. This work is supported by the National Science Foundation (Award # 1826666). Sealy is supported by the South African Research Chairs programme of the National Research Foundation and the Department of Science and Technology, grant no 84407. We would also like to thank the University of Cape Town Archaeology Department and Human Evolution Research Institute which have provided substantial logistical support for the research described here.

CONFLICT OF INTEREST

All authors are not aware of any conflict of interest associated with the results of this study.

DATA AVAILABILITY STATEMENT

Data sharing is not applicable to this article as no new data were created or analyzed in this study.

ORCID

David R. Braun https://orcid.org/0000-0002-7300-2635 Andrew W. Kandel https://orcid.org/0000-0002-9889-9418

REFERENCES

- Potts R. 1998. Environmental hypotheses of hominin evolution. Am J Phys Anthropol 107:93–136.
- [2] Kingston JD. 2007. Shifting adaptive landscapes: progress and challenges in reconstructing early hominid environments. Am J Phys Anthropol 134:20–58.
- [3] Boivin NL, Zeder MA, Fuller DQ, et al. 2016. Ecological consequences of human niche construction: examining long-term anthropogenic shaping of global species distributions. Proc Natl Acad Sci USA 113: 6388–6396.
- [4] Smith BD, Zeder MA. 2013. The onset of the anthropocene. Anthropocene 4:8-13.
- [5] Barnosky AD, Hadly EA, Gonzalez P, et al. 2017. Merging paleobiology with conservation biology to guide the future of terrestrial ecosystems. Science 355:eaah4787.
- [6] Laland KN, O'Brien MJ. 2010. Niche construction theory and archaeology. J Archaeol Method Theory 17:1–20.
- [7] Bird D, O'Connell JF. 2006. Behavioral ecology and archaeology. J Archaeol Res 14:143–188.
- [8] Potts R. 1998. Variability selection in hominid evolution. Evol Anthropol 7:81–96.
- [9] Foley R, Lahr MM. 2003. On stony ground: lithic technology, human evolution, and the emergence of culture. Evol Anthropol 12: 109–122.
- [10] Grove M. 2011. Change and variability in Plio-Pleistocene climates: modelling the hominin response. J Archaeol Sci 38:3038–3047.
- [11] Bobe R, Carvalho S. 2019. Hominin diversity and high environmental variability in the Okote member, Koobi Fora formation, Kenya. J Hum Evol 126:91–105.

WILEY_Evolutionary Anthropology_

- [12] Blome MW, Cohen AS, Tryon CA, et al. 2012. The environmental context for the origins of modern human diversity: a synthesis of regional variability in African climate 150,000–30,000 years ago. J Hum Evol 62:563–592.
- [13] Rezek Z, Holdaway SJ, Olszewski DI, et al. 2020. Aggregates, formational emergence, and the focus on practice in stone artifact archaeology. J Archaeol Method Theory 1–42. http://dx.doi.org/10. 1007/s10816-020-09445-y
- [14] Marean CW, Anderson RJ, Bar-Matthews M, et al. 2015. A new research strategy for integrating studies of paleoclimate, paleoenvironment, and paleoanthropology. Evol Anthropol 24:62–72.
- [15] Blumenschine RJ, Masao F. 1991. Living sites at Olduvai Gorge, Tanzania? Preliminary landscape archaeology results in the basal bed II lake margin zone. J Hum Evol 21:451–462.
- [16] Presnyakova D, Braun DR, Conard NJ, et al. 2016. Site fragmentation, hominin mobility and LCT variability reflected in the early Acheulean record of the Okote member, at Koobi Fora, Kenya. J Hum Evol 125:159–180.
- [17] Bar-Matthews M, Marean CW, Jacobs Z, et al. 2010. A high resolution and continuous isotopic speleothem record of paleoclimate and paleoenvironment from 90 to 53 ka from pinnacle point on the south coast of South Africa. Quat Sci Rev 29:2131–2145.
- [18] Behrensmeyer AK, Kidwell SM, Gastaldo RA. 2000. Taphonomy and paleobiology. Paleobiology 26:103–147.
- [19] Bailey G. 2007. Time perspectives, palimpsests and the archaeology of time. J Anthropol Archaeol 26:198–223.
- [20] Perry G, Wainwright J, Etherington TR, et al. 2016. Experimental simulation: using generative modeling and palaeoecological data to understand human-environment interactions. Front Ecol Evol 4:109.
- [21] Davies B, Holdaway SJ, Fanning PC. 2018. Modeling relationships between space, movement, and lithic geometric attributes. Am Antiq 83:444–461.
- [22] Cowling RM, Esler KJ, Midgley GF, et al. 1994. Plant functional diversity, species diversity and climate in arid and semi-arid southern Africa. J Arid Environ 27:141–158.
- [23] Ellis EC. 2015. Ecology in an anthropogenic biosphere. Ecol Monogr 85:287–331.
- [24] Riel-Salvatore J. 2010. A niche construction perspective on the middle-upper paleolithic transition in Italy. J Archaeol Method Theory 17:323-355.
- [25] Manning J, Goldblatt P. 2012. Plants of the greater cape floristic region. In: 1: The Core Cape flora, Cape Town: South African National Biodiversity Institute.
- [26] Linder HP. 2003. The radiation of the Cape flora, southern Africa. Biological Reviews 78:597-638.
- [27] Van Wilgen BW, Richardson DM, Seydack AHW. 1994. Managing fynbos for biodiversity: constraints and options in a fire-prone environment. S Afr J Sci 90:322–328.
- [28] Skead CJ, Boshoff AF, Kerley GIH, et al. 2011. Historical incidence of the larger land mammals in the broader Northern and Western Cape, Port Elizabeth: Centre for African Conservation Ecology, Nelson Mandela Metropolitan University.
- [29] Cowling RM, Lombard AT. 2002. Heterogeneity, speciation/extinction history and climate: explaining regional plant diversity patterns in the Cape Floristic Region. Divers Distrib 8:163–179.
- [30] Cowling RM, Rundel PW, Lamont BB, et al. 1996. Plant diversity in mediterranean-climate regions. Trends Ecol Evol 11:362–366.
- [31] Braun DR, Levin NE, Stynder D, et al. 2013. Mid-Pleistocene Hominin occupation at Elandsfontein, Western Cape, South Africa. Quat Sci Rev 82:145–166.
- [32] Thom H. 1952. The Journal of Jan van Riebeeck, Cape Town: Balkema.
- [33] Baxter AJ, Meadows ME. 1994. Palynological evidence for the impact of colonial settlement within lowland fynbos: a high-resolution study from the Verlorenvlei, southwestern Cape Province, South Africa. Hist Biol 9:61–70.

- [34] Jerardino A, Marean CW. 2010. Shellfish gathering, marine paleoecology and modern human behavior: perspectives from cave PP13B, Pinnacle Point, South Africa. J Hum Evol 59:412–424.
- [35] Klein RG, Avery G, Cruz-Uribe K, et al. 2004. The Ysterfontein 1 middle stone age site, South Africa, and early human exploitation of coastal resources. Proc Natl Acad Sci USA 101:5708–5715.
- [36] Klein RG. 1984. Mammalian extinctions and stone age people in Africa. In: Martin PS, Klein RG, editors. Quaternary extinctions, Tucson, Arizona: University of Arizona Press. p 553–573.
- [37] Klein RG, Avery G, Cruz-Uribe K, et al. 2007. The mammalian fauna associated with an archaic hominin skullcap and later Acheulean artifacts at Elandsfontein, Western Cape Province. S Afr J Hum Evol 52: 164–186.
- [38] Klein RG. 1983. Palaeoenvironmental implications of quaternary large mammals in the fynbos biome. S Afr Natl Sci Program Rep 75: 116–138.
- [39] Hare V, Sealy J. 2013. Middle Pleistocene dynamics of southern Africa's winter rainfall zone from δ13C and δ18O values of Hoedjiespunt faunal enamel. Palaeogeogr Palaeoclimatol Palaeoecol 374:72–80.
- [40] Brown KS, Marean CW, Herries AIR, et al. 2009. Fire as an engineering tool of early modern humans. Science 325:859–862.
- [41] Berna F, Goldberg P, Horwitz LK, et al. 2012. Microstratigraphic evidence of in situ fire in the Acheulean strata of Wonderwerk Cave, Northern Cape province, South Africa. Proc Natl Acad Sci USA 109: 1215–1220.
- [42] Bliege Bird R, Bird DW, Codding BF, et al. 2008. The "fire stick farming" hypothesis: Australian Aboriginal foraging strategies, biodiversity, and anthropogenic fire mosaics. Proc Natl Acad Sci USA 105: 14796-14801.
- [43] Steele TE, Klein RG. 2009. Late Pleistocene subsistence strategies and resource intensification in Africa. In: The evolution of Hominin diets, Netherlands: Springer. p 113–126.
- [44] Stiner MC, Kuhn SL. 2016. Are we missing the "sweet spot" between optimality theory and niche construction theory in archaeology? J Anthropol Archaeol 44:177–184.
- [45] Meadows ME, Baxter AJ. 1999. Late quaternary palaeoenvironments of the southwestern Cape, South Africa: a regional synthesis. Quat Int 57–8:193–206.
- [46] Barnola J-M, Raynaud D, Korotkevich YS, et al. 1987. Vostok ice core provides 160,000-year record of atmospheric CO2. Nature 329: 408–414.
- [47] Mabbutt JA. 1956. The physiography and surface geology of the Hopefield fossil site. Trans R Soc S Afr 35:21–58.
- [48] Klein RG. 2000. The earlier stone age of southern Africa. S Afr Archaeol Bull 55:107–122.
- [49] Grove M. 2011. Speciation, diversity, and mode 1 technologies: the impact of variability selection. J Hum Evol 61:306–319.
- [50] Morgan TJ. 2016. Testing the cognitive and cultural niche theories of human evolution. Curr Anthropol 57:370–377.
- [51] Dominguez-Rodrigo M. 2009. Are all Oldowan sites palimpsests? If so, what can they tell us about hominid carnivory? In: Hovers E, Braun DR, editors. Interdisciplinary approaches to the Oldowan, Dordrecht: Springer. p 129–147.
- [52] Braun D, Harris JW. 2009. Plio-Pleistocene technological variation: a view from the KBS Mbr., Koobi Fora formation. In: Toth N, Schick K, editors. The cutting edge: new approaches to the archaeology of human origins, Gosport: Stone Age Institute Press. p 17–32.
- [53] Potts R, Behrensmeyer AK, Ditchfield P. 1999. Paleolandscape variation and early Pleistocene hominid activities: members 1 and 7, Olorgesailie formation, Kenya. J Hum Evol 37:747–788.
- [54] Režek Ž, Dibble HL, McPherron SP, et al. 2018. Two million years of flaking stone and the evolutionary efficiency of stone tool technology. Nat Ecol Evol 2:628–633.
- [55] Kuhn SL. 1994. A formal approach to the design and assembly of mobile toolkits. Am Antiq 59:426–442.

Evolutionary Anthropology_WILEY^{___61}

- [56] Holdaway SJ, Fanning PC, Rhodes EJ, et al. 2010. Human response to Palaeoenvironmental change and the question of temporal scale. Palaeogeogr Palaeoclimatol Palaeoecol 292:192–200.
- [57] Zeder MA. 2012. The broad spectrum revolution at 40: resource diversity, intensification, and an alternative to optimal foraging explanations. J Anthropol Archaeol 31:241–264.
- [58] Odling-Smee J. 2007. Niche inheritance: a possible basis for classifying multiple inheritance systems in evolution. Biol Theory 2: 276–289.
- [59] Faith JT, Rowan J, Du A, et al. 2018. Plio-Pleistocene decline of African megaherbivores: no evidence for ancient hominin impacts. Science 362:938–941.
- [60] Stephens L, Fuller D, Boivin N, et al. 2019. Archaeological assessment reveals Earth's early transformation through land use. Science 365: 897–902.
- [61] Lake MW. 2015. Explaining the past with ABM: on modelling philosophy. In: Wurzer G, Kowarik K, Reschreiter H, editors. Agent-based modeling and simulation in archaeology, New York: Springer. p 3–35.
- [62] Gifford-Gonzalez D. 1991. Bones are not enough: analogues, knowledge, and interpretive strategies in zooarchaeology. J Anthropol Archaeol 10:215–254.
- [63] Servedio MR, Brandvain Y, Dhole S, et al. 2014. Not just a theory the utility of mathematical models in evolutionary biology. PLoS Biol 12:e1002017.
- [64] Premo LS. 2007. Exploratory agent-based models: towards an experimental ethnoarchaeology. In: Clark JT, Hagermeister EM, editors. Digital discovery: exploring new frontiers in human heritage. CAA 2006, Budapest: Archaeolingua Press. p 29–36.
- [65] Luyt J, Hare VJ, Sealy J. 2019. The relationship of ungulate δ13C and environment in the temperate biome of southern Africa, and its palaeoclimatic application. Palaeogeogr Palaeoclimatol Palaeoecol 514: 282–291.
- [66] Lehmann SB, Braun DR, Dennis KJ, et al. 2016. Stable isotopic composition of fossil mammal teeth and environmental change in southwestern South Africa during the Pliocene and Pleistocene. Palaeogeogr Palaeoclimatol Palaeoecol 457:396–408.
- [67] Vogel JC, Ful A, Ellis RP. 1978. Geographical distribution of Kranz grasses in South Africa. South Afr J Sci 74:209–215.
- [68] Ungar PS, Merceron G, Scott RS. 2007. Dental microwear texture analysis of Varswater bovids and early Pliocene paleoenvironments of Langebaanweg, Western Cape Province, South Africa. J Mamm Evol 14:163–181.
- [69] Chase BM, Meadows ME. 2007. Late quaternary dynamics of southern Africa's winter rainfall zone. Earth-Sci Rev 84:103–138.
- [70] Shi N, Schneider R, Beug H-J, Dupont LM. 2001. Southeast trade wind variations during the last 135 kyr: evidence from pollen spectra in eastern South Atlantic sediments. Earth and Planetary Science Letters 187:311–321.
- [71] Scherjon F, Bakels C, MacDonald K, et al. 2015. Burning the land: an ethnographic study of off-site fire use by current and historically documented foragers and implications for the interpretation of past fire practices in the landscape. Curr Anthropol 56:299–326.
- [72] Mentzer SM. 2014. Microarchaeological approaches to the identification and interpretation of combustion features in prehistoric archaeological sites. J Archaeol Method Theory 21:616–668.
- [73] Brittingham A, Hren MT, Hartman G, et al. 2019. Geochemical evidence for the control of fire by middle palaeolithic Hominins. Sci Rep 9:1–7.
- [74] Douglass MJ, Holdaway SJ, Fanning PC, et al. 2008. An assessment and archaeological application of cortex measurement in lithic assemblages. Am Antiq 73:513–526.
- [75] Kandel AW, Bolus M, Bretzke K, et al. 2016. Increasing behavioral flexibility? An integrative macro-scale approach to understanding the Middle Stone Age of southern Africa. J Archaeol Method Theory 23: 623–668.

- [76] Dietl H, Kandel AW, Conard NJ. 2005. Middle stone age settlement and land use at the open-air sites of Geelbek and Anyskop, South Africa. J Afr Archaeol 3:233–244.
- [77] Fuchs M, Kandel AW, Conard NJ, et al. 2008. Geoarchaeological and chronostratigraphical investigations of open-air sites in the Geelbek Dunes, South Africa. Geoarchaeology 23:425–449.
- [78] Kandel AW, Felix-Henningsen P, Conard NJ. 2003. An overview of the spatial archaeology of the Geelbek Dunes, Western Cape, South Africa. In: Füleky G, editor. Papers of the 1st International Conference on Archaeology and Soils, Oxford: British Archaeological Reports. p 37–44.
- [79] Klein RG, Cruz-Uribe K. 1991. The bovids from Elandsfontein, South Africa, and their implications for the age, palaeoenvironment, and origins of the site. Afr Archaeol Rev 9:21–79.
- [80] Singer R, Wymer J. 1968. Archaeological investigations at the Saldanha skull site in South Africa. S Afr Archaeol Bull 23:63–74.
- [81] Butzer KW. 1973. Re-evaluation of the geology of the Elandsfontein (Hopefield) site, south-western cape, South Africa. S Afr J Sci 69: 234–238.
- [82] Klein RG. 1978. The fauna and overall interpretation of the "Cutting 10" Acheulean site at Elandsfontein (Hopefield), southwestern Cape Province, South Africa. Quat Res 10:69–83.
- [83] Forrest FL, Stynder DD, Bishop LC, et al. 2018. Zooarchaeological reconstruction of newly excavated middle Pleistocene deposits from Elandsfontein, South Africa. J Archaeol Sci Rep 17:19–29.
- [84] Lehmann SB, Levin NE, Braun DR, et al. 2018. Environmental and ecological implications of strontium isotope ratios in mid-Pleistocene fossil teeth from Elandsfontein, South Africa. Palaeogeogr Palaeoclimatol Palaeoecol 490:84–94.
- [85] Patterson DB, Lehmann SB, Matthews T, et al. 2016. Stable isotope ecology of Cape dune mole-rats (*Bathyergus suillus*) from Elandsfontein, South Africa: implications for C4 vegetation and hominin paleobiology in the Cape Floral Region. Palaeogeogr Palaeoclimatol Palaeoecol 457:409-421.
- [86] Feblot-Augustins J. 1990. Exploitation des matières premières dans l'Acheuléen d'Afrique: perspectives comportementales. Paleo 2:27–42.
- [87] Barton CM, Riel-Salvatore J. 2014. The formation of lithic assemblages. J Archaeol Sci 46:334–352.
- [88] Premo LS. 2015. Mobility and cultural diversity in central-place foragers: implications for the emergence of modern human behavior. In: Learning Strategies and Cultural Evolution during the Palaeolithic. Japan: Springer. p 45–65.
- [89] Holdaway S, Douglass M. 2012. A twenty-first century archaeology of stone artifacts. J Archaeol Method Theory 19:101–131.
- [90] Grove M. 2009. Hunter-gatherer movement patterns: causes and constraints. J Anthropol Archaeol 28:222–233.
- [91] Kuhn SL, Raichlen DA, Clark AE. 2016. What moves us? How mobility and movement are at the center of human evolution. Evol Anthropol 25:86–97.
- [92] Blumenschine RJ, Masao FT, Tactikos JC, et al. 2008. Effects of distance from stone source on landscape-scale variation in Oldowan artifact assemblages in the Paleo-Olduvai Basin, Tanzania. J Archaeol Sci 35:76–86.
- [93] Binford LR. 1979. Organization and formation processes: looking at curated technologies. J Anthropol Res 35:255–273.
- [94] Bowman DMJS, Balch JK, Artaxo P, et al. 2009. Fire in the earth system. Science 324:481–484.
- [95] Bush MB, Hansen BCS, Rodbell DT, et al. 2005. A 17 000-year history of Andean climate and vegetation change from Laguna de Chochos, Peru. J Quat Sci 20:703–714.
- [96] Kraaij T. 2010. Changing the fire management regime in the renosterveld and lowland fynbos of the Bontebok National Park. S Afr J Bot 76:550–557.
- [97] Daniau A-L, Sanchez Goni MF, Martinez P, et al. 2013. Orbital-scale climate forcing of grassland burning in southern Africa. Proc Natl Acad Sci USA 110:5069–5073.

62 WILEY Evolutionary Anthropology

[98] Lasslop G, Kloster S. 2017. Human impact on wildfires varies between regions and with vegetation productivity. Environ Res Lett 12:115011

AUTHOR BIOGRAPHIES

David R. Braun is a Professor of Anthropology in the Center for the Advanced Study of Human Paleobiology at George Washington University. He studies human behavior throughout the Plio-Pleistocene of Africa.

John Tyler Faith is an Associate Professor of Anthropology at the University of Utah and Curator of Archaeology at the Natural History Museum of Utah. He studies the relationships between Quaternary mammals and environmental change with an emphasis on the African record.

Matthew J. Douglass is the program coordinator of the Master of Applied Sciences in the Science for Educators Specialization at the University of Nebraska, Lincoln. He investigates modern and prehistoric human environmental interaction in semi-arid regions of the world.

Benjamin Davies is a post-doctoral fellow in the Department of Anthropology at the University of Utah. He investigates population dynamics and mobility of human groups in the past and how that patterning forms in archaeological landscapes.

Mitchell J. Power is an Associate Professor of Geography and Curator of Botany at the Garrett Herbarium at the Natural History Museum of Utah. He studies how climate change in the past is linked to wildfires and how vegetation communities respond to these changes.

Vera Aldeias is a researcher at the Interdisciplinary Center for Archaeology and the Evolution of Human Behavior at the University of Algarve. She studies geoarchaeology and the investigation of human behavior from the sedimentary signatures at archaeological sites.

Nicholas J. Conard is Professor and Director of the Department of Early Prehistory and Quaternary Ecology and the founding Director of the Institute of Archaeological Sciences at the University of Tubingen. He is the co-founder of the Senckenberg Center for Human Evolution and Paleoenvironment. He studies Paleolithic archaeology and the spatial analysis of archaeological sites. His research covers the evolution and dispersal of modern humans and the settlement history of western Eurasia and Africa.

Russell Cutts is a Lecturer in the Department of History and Social Science at Oxford College of Emory University. He studies aspects of the origins of pyrotechnology in Africa.

Larisa R. G. DeSantis is an Associate Professor of Biological Sciences at Vanderbilt University. She conducts interdisciplinary research aimed at understanding ecological and evolutionary responses to global change at a variety of spatial and temporal scales. Her research integrates the fields of ecology and evolution to answer questions about mammalian communities in the present and past. **Lydie M. Dupont** is a research scientist in the Marine Geology Group at the University of Bremen. She studies the development of African vegetation in association with climate change through proxies of paleoenvironments.

Irene Esteban is a post-doctoral scientist at the University of Witwatersrand. She uses paleobotanic proxies from the archaeological record to study the exploitation of vegetal resources by past populations and past environmental conditions.

Andrew W. Kandel is a research scientist in "The Role of Culture in Early Expansions of Humans" of the Heidelberg Academy of Sciences and Humanities in Tubingen, Germany. He studies diachronic settlement patterns and landscape archaeology as well as subsistence patterns at archaeological sites in Eurasia and Africa.

Naomi E. Levin is an Associate Professor of Geology at the University of Michigan. She studies how Earth's organisms and landscapes respond to past climatic changes.

Julie Luyt is a Research Officer at the Department of Archaeology at the University of Cape Town. Her research involves the application of isotopic models of modern animals to understand changes in environment and climate in archaeological and paleontological assemblages from southern Africa.

John Parkington is an Emeritus Professor in the Department of Archaeology at the University of Cape Town. His research is directed at understanding hunter-gatherer settlement in the fynbos biome of the Western Cape of South Africa.

Robyn Pickering is a Senior Lecturer in the Department of Geological Sciences at the University of Cape Town. She studies isotope geochemistry to understand where and when early human ancestors evolved and the environments they lived in.

Lynne Quick is a Research Fellow at Nelson Mandela University. She is a paleoecologist that uses palynology to reconstruct the paleoenvironments of southern Africa.

Judith Sealy is the South Africa Research Chair in Stable Isotopes at the University of Cape Town. She directs the Stable Light Isotope Laboratory at the University of Cape Town and investigates the diets and environments of communities that lived in Africa and elsewhere throughout the Pleistocene, Holocene and historic times.

Deano Stynder is a Senior Lecturer in the Department of Archaeology at the University of Cape Town. His research focuses on understanding the ecological and climatic conditions under which our hominin ancestors evolved.

How to cite this article: Braun DR, Faith JT, Douglass MJ, et al. Ecosystem engineering in the Quaternary of the West Coast of South Africa. *Evolutionary Anthropology*. 2021;30: 50–62. https://doi.org/10.1002/evan.21886